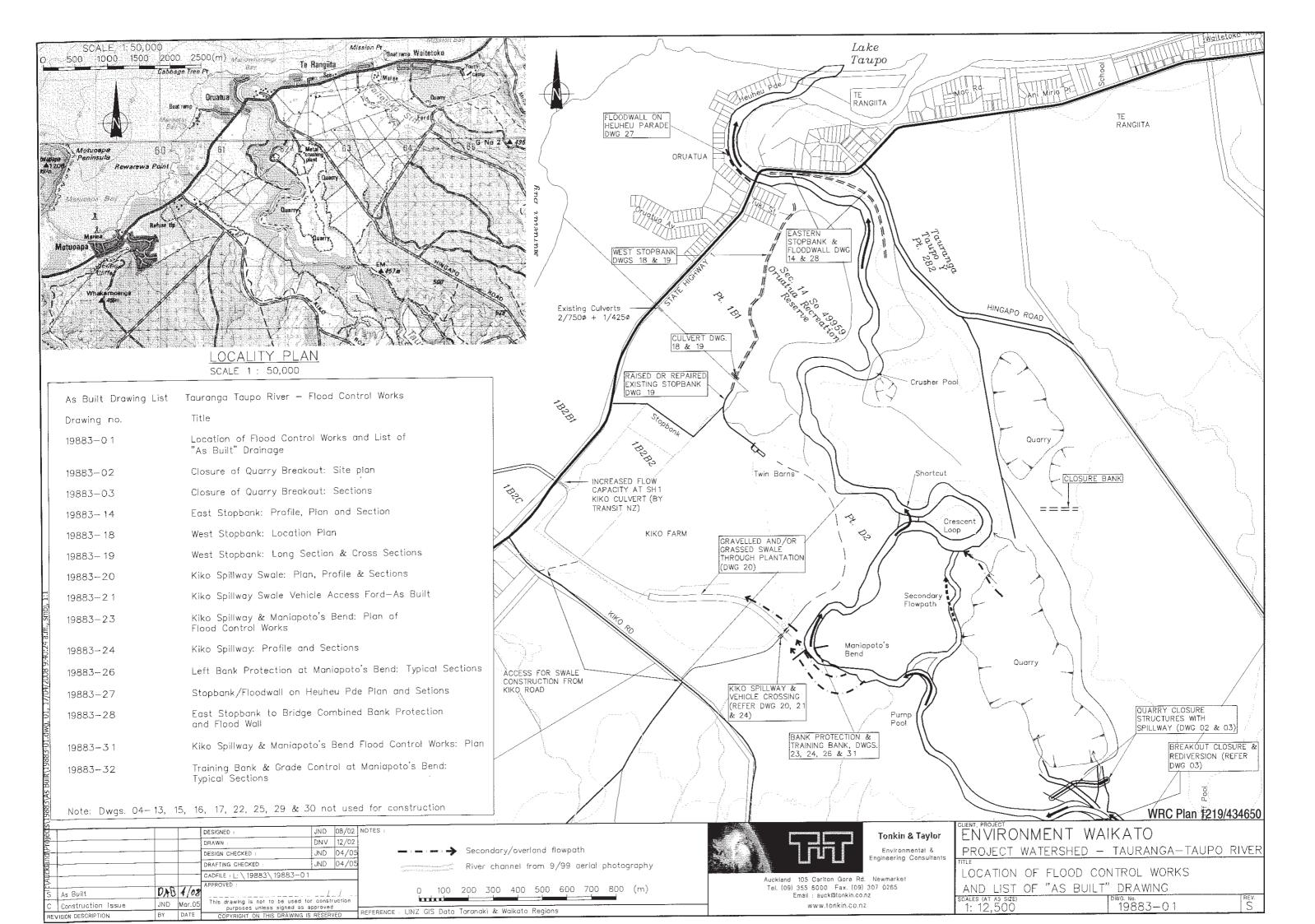
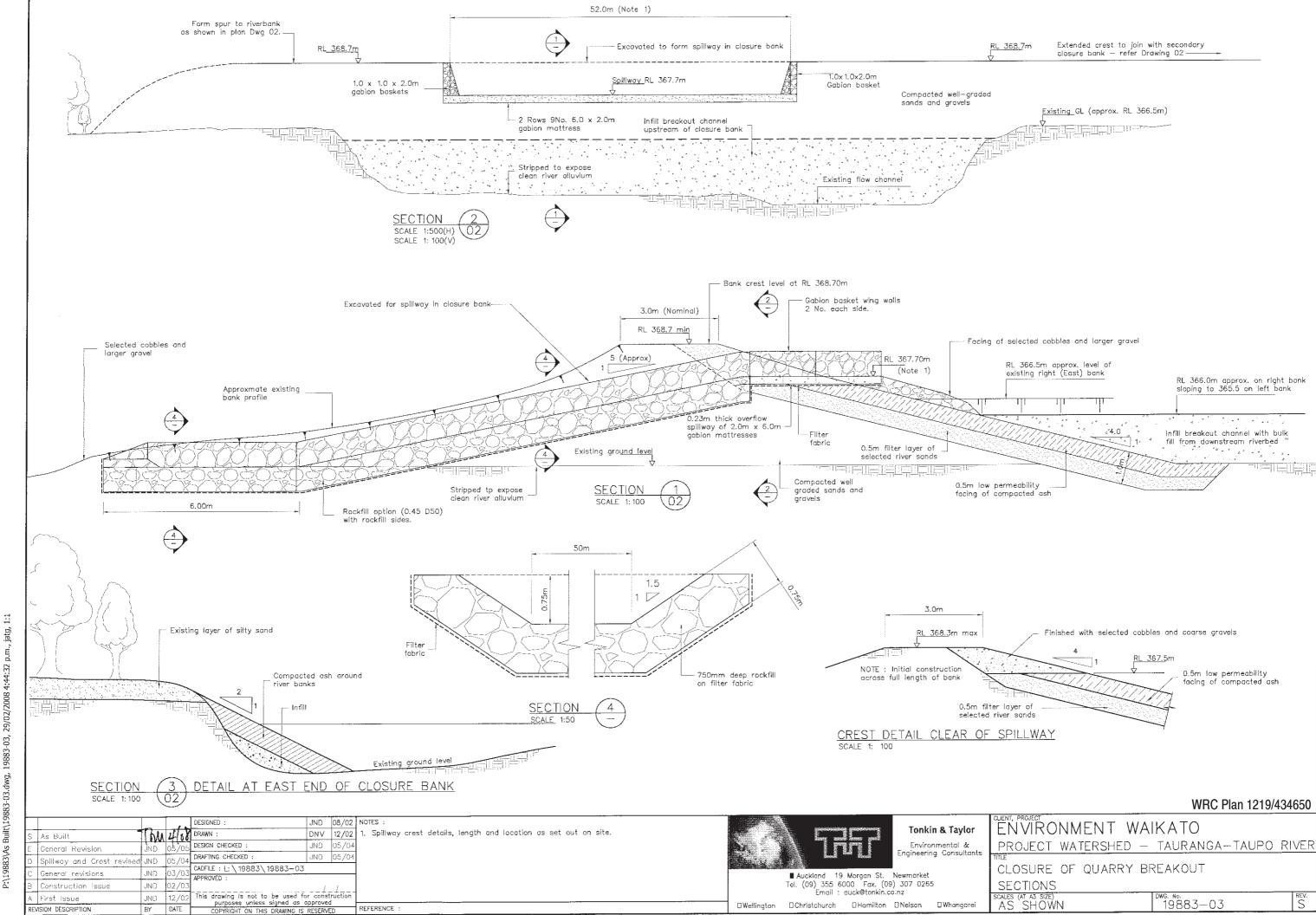
Appendix G: As Built Design Drawings

WRC supplied design drawings



REFERENCE



REFERENCE

□Wellington □Christchurch □Hamilton □Nelson □Whangarei

REVISION DESCRIPTION

Twin barns

1300m

Strip topsoil & respread

363m

362m

36 1m

360m

359m

358m

1900m

LEGEND

1800m

Stopbank crest

Ground level

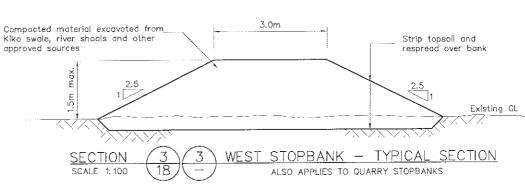
Design '50yr' flood leve

1700m

1600m

1500m

1400m



825¢ Rubber ring-jointed reinforced RL 36 1.0m concrete (RRJRC) culvert 300 Hand-compacted selected fil Filter fabric River cobbles or CULVERT TRENCH DETAIL SCALE 1: 100

WRC Plan 1219/434650

RL_360,20m

West boundary of

100m

Tuki Street properties

200m

300m

Tonkin & Taylor

-825¢ RRJRC culvert

600m

500m

RL 360.90m

RL 36 1, 10m

80⁰m

Original stopbank

1000m

LONG SECTION - WEST STOPBANK HORIZONTAL SCALE 1:5000, VERTICAL SCALE 1:100

1100m

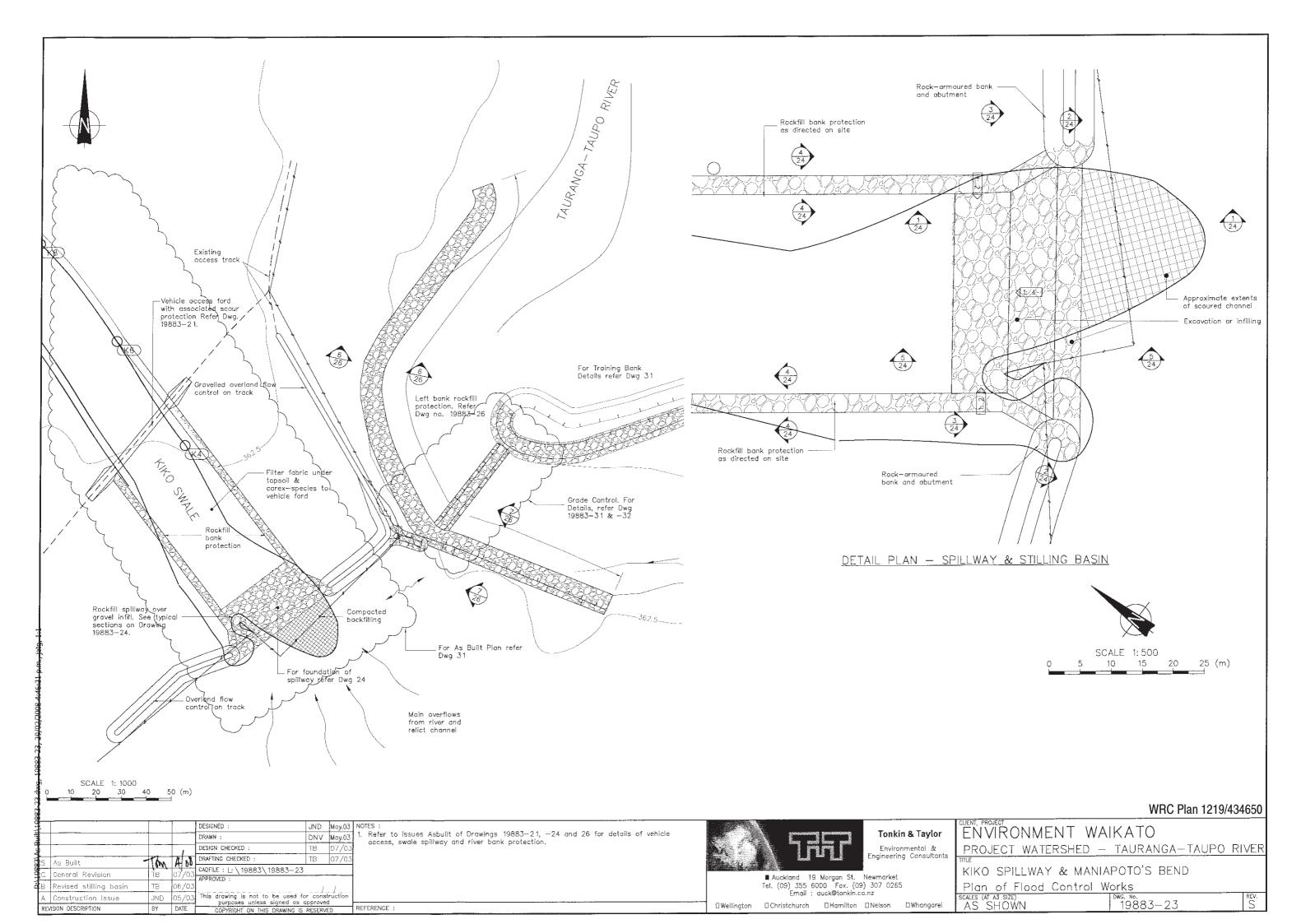
1200m

Environmental & Engineering Consultants

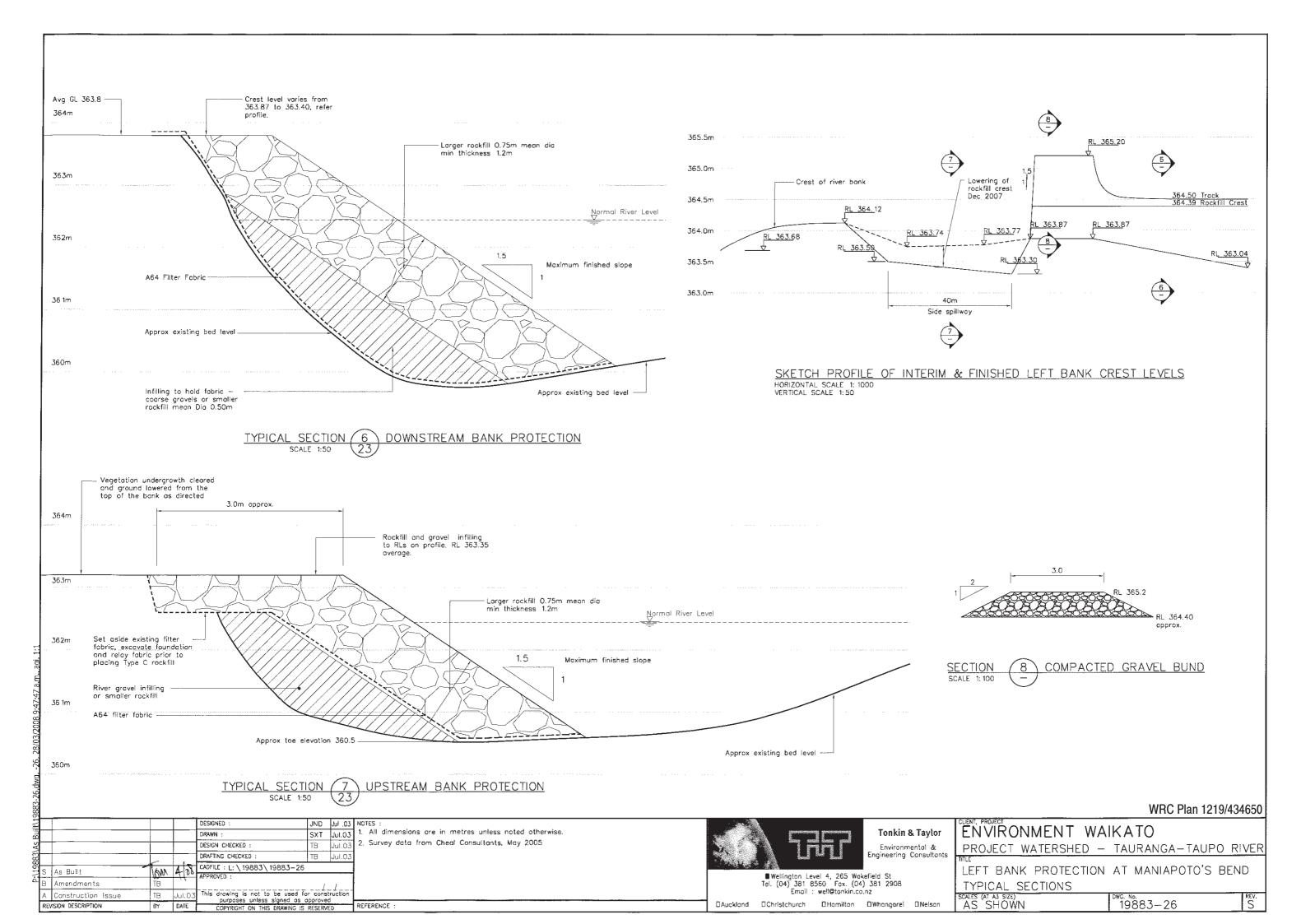
■ Auckland 19 Morgan St. Newmarket Tel. (09) 355 6000 Fax. (09) 307 0265

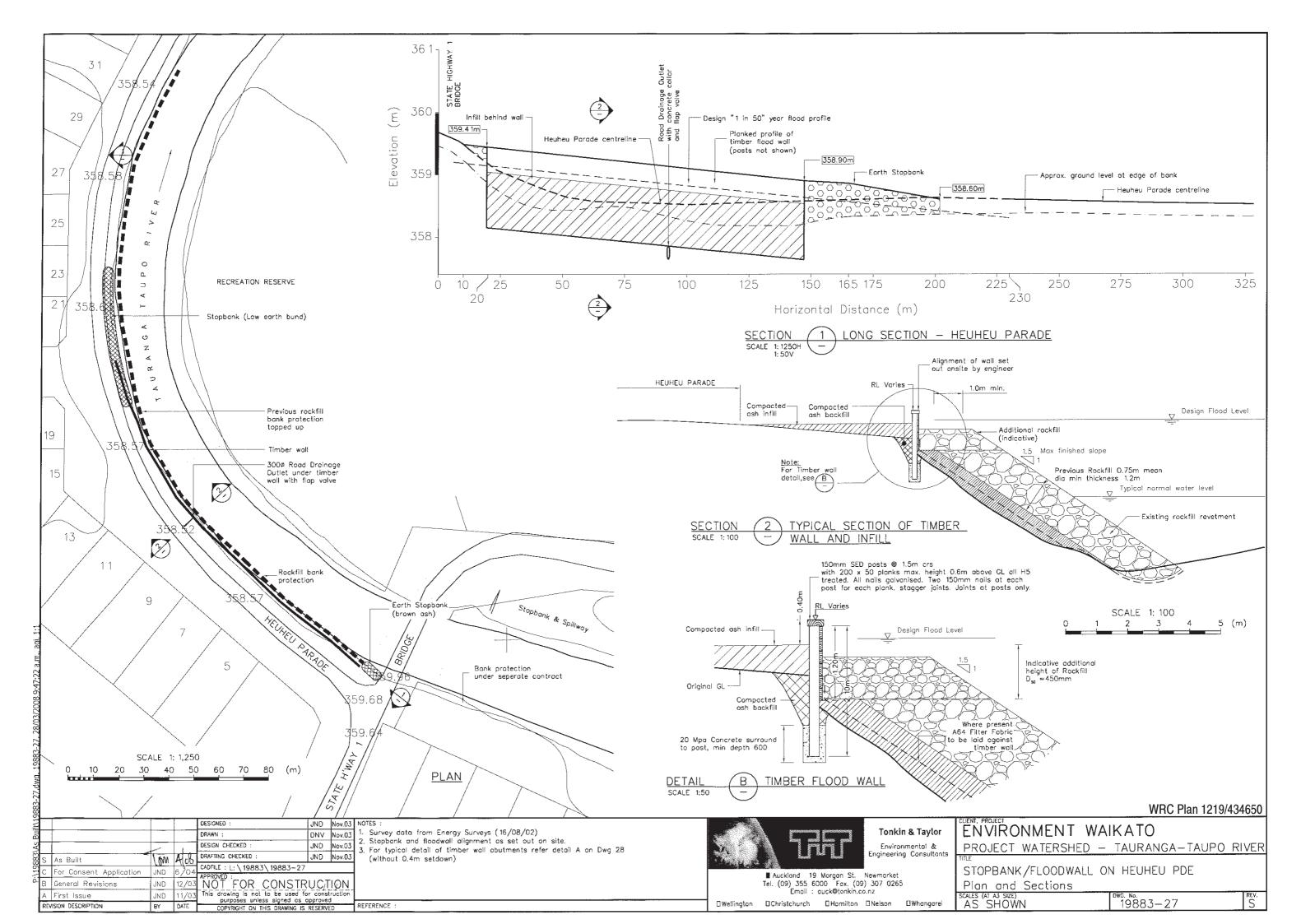
ENVIRONMENT WAIKATO PROJECT WATERSHED - TAURANGA-TAUPO RIVER WEST STOPBANK LONG SECTION AND CROSS SECTIONS scales (at as size) AS SHOWN

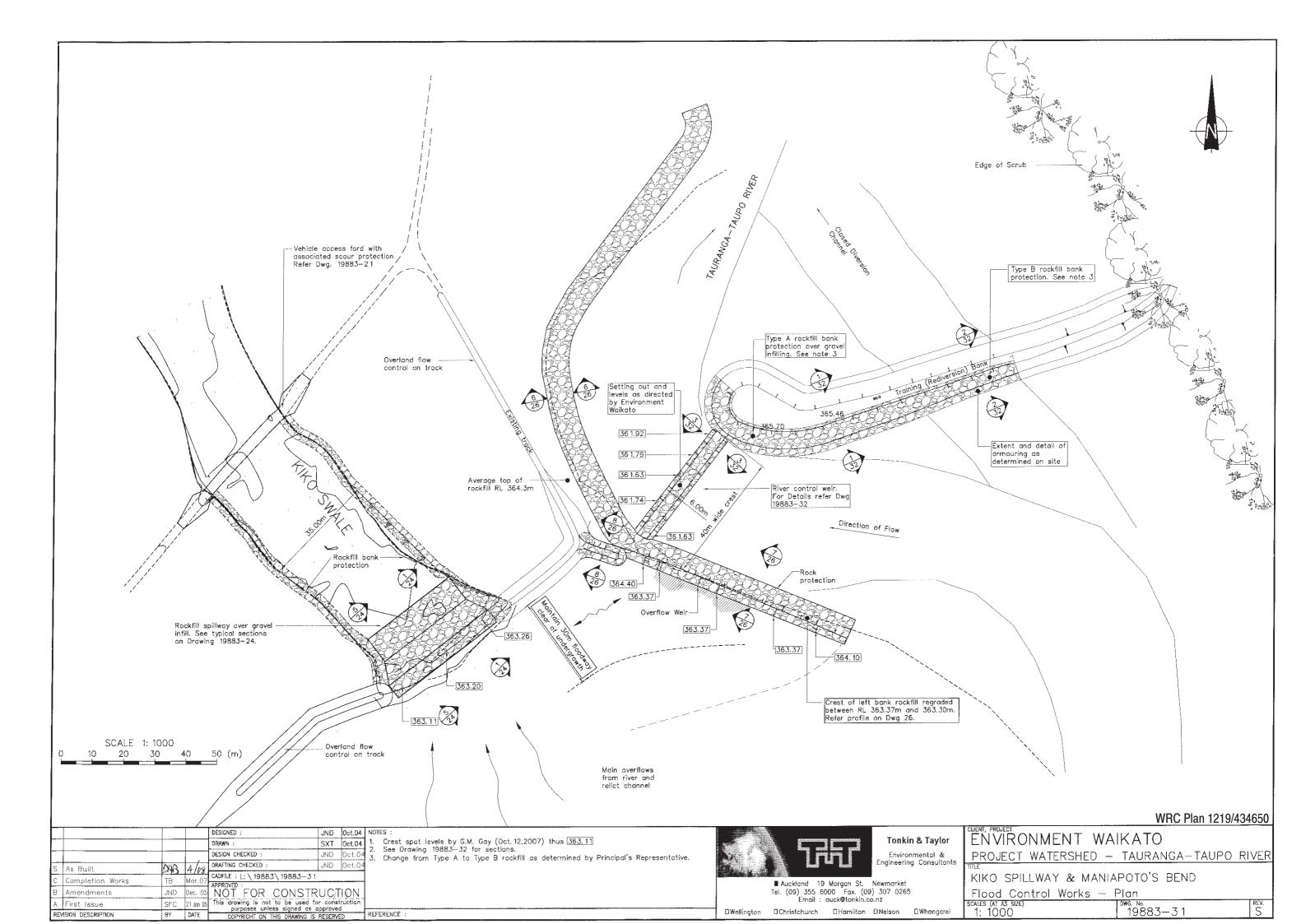
@Wellington @Christchurch @Hamilton @Nelson @Whangarei

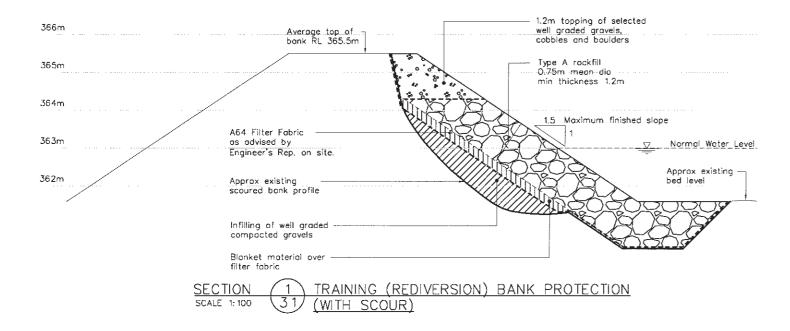


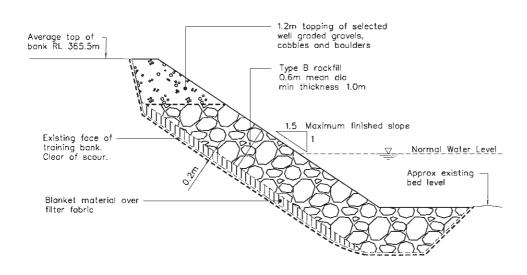
REFERENCE :



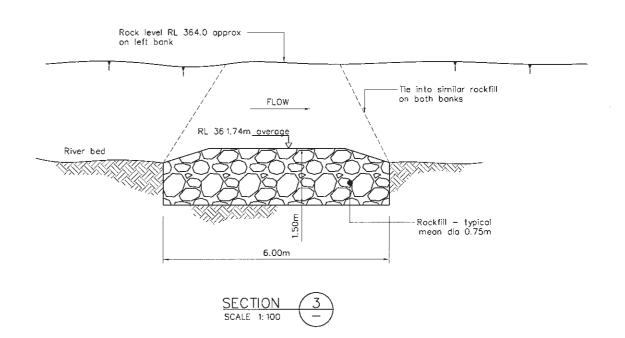








SECTION 2 TRAINING (REDIVERSION) BANK PROTECTION (CLEAR OF SCOUR)



WRC Plan 1219/434650

3					DESIGNED : JN	4D []	Jul .03	NOTES :
B					DRAWN: SX	XT J	Jul.03	All dimensions are in metres unless noted otherwise. For locations of sections see plan on Dwg 19883—31
P-\19883\As					DESIGN CHECKED : JN	ND C		3. River control weir crest RLs to be confirmed prior to completion of construction.
	S	As Built	DAG	4/08	DRAFTING CHECKED : JN	ND C	Oct.04	
	С	Construction	TB	L5 Z (1) / I	CADFILE : L: \ 19883\ 19883-32 APPROVED :			
	В	Issue for Tender	T8	3/00	NOT FOR CONSTRUC	IC/TION		
	Α	First Issue	SEC	21 Jon 05	This drawing is not to be used for or purposes unless signed as appr	constru	uction	
	REV	VISION DESCRIPTION	BY	DATE	COPYRIGHT ON THIS DRAWING IS RES)	REFERENCE :

Tonkin & Taylor

Environmental &

Environmental & Engineering Consultants

■ Wellington Level 4, 265 Wakefield St Tel. (04) 381 8560 Fox. (04) 381 2908 Emgil: well@tonkin.co.nz

DAuckland DChristchurch DHamilton DWhangarei DNelson

ENVIRONMENT WAI	IKATO								
PROJECT WATERSHED -	TAURANGA-TAUPO_RI	VER							
TRAINING BANK PROTECTION & RIVER CONTROL WEIR AT MANIAPOTO'S BEND — Typical Sections									
scales (at as size) AS SHOWN	DWG. No. 19883-32	S REV.							