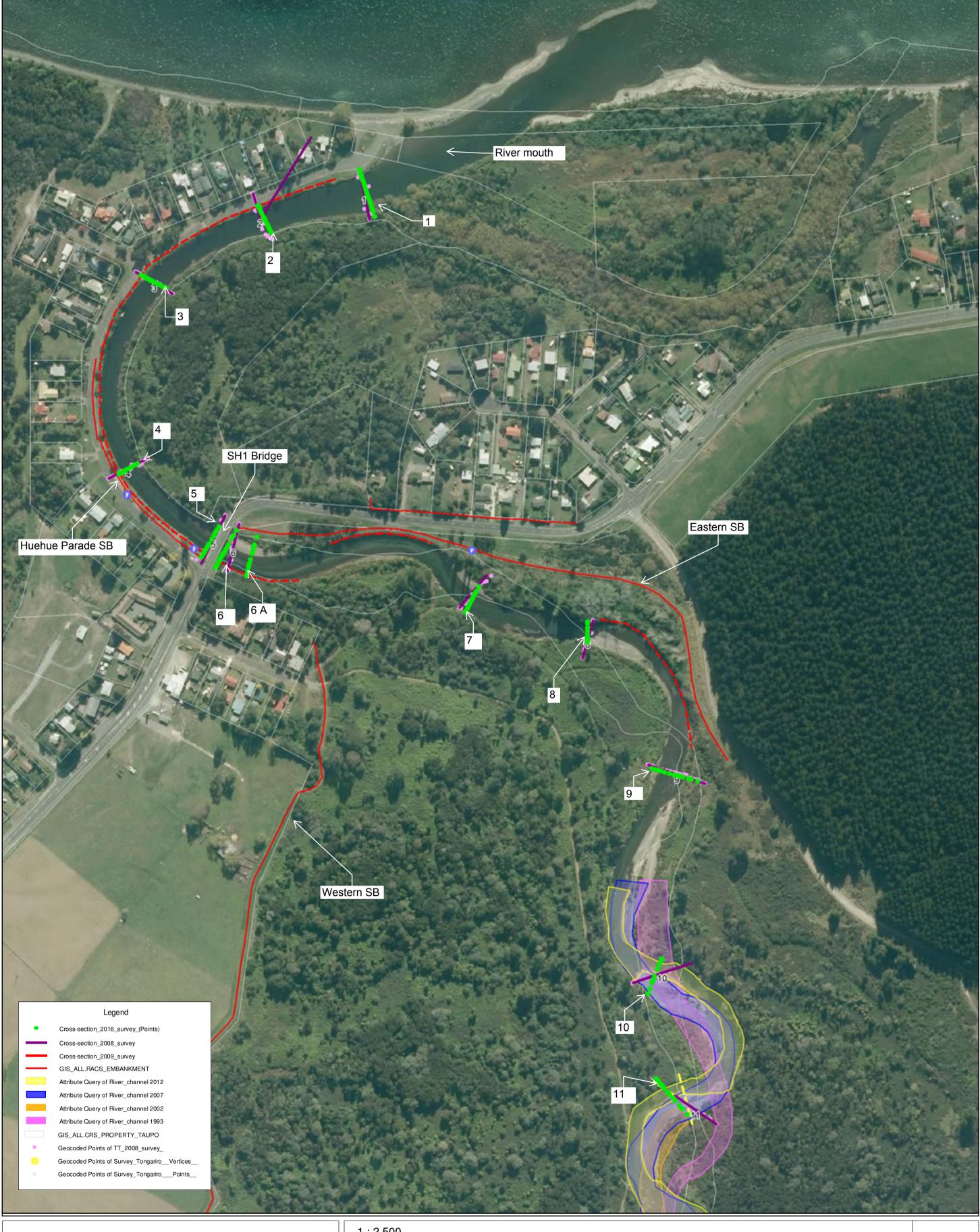

### **Appendix E:** Cross section locations



Created by: Russell L
Projection: NZTM
Pate: 5 Oct 2015

Status: Draft
Request No.: 30920
File name: 30920\_Tauranga\_Taupo\_&\_
Tongariro River Cross-section Survey

For Waikato Regional Council staff only



#### ACKNOWLEDGEMENTS AND DISCLAIMERS

Digital photographic imagery Sourced From Terralink International Limited, 2002. COPYRIGHT RESERVED.

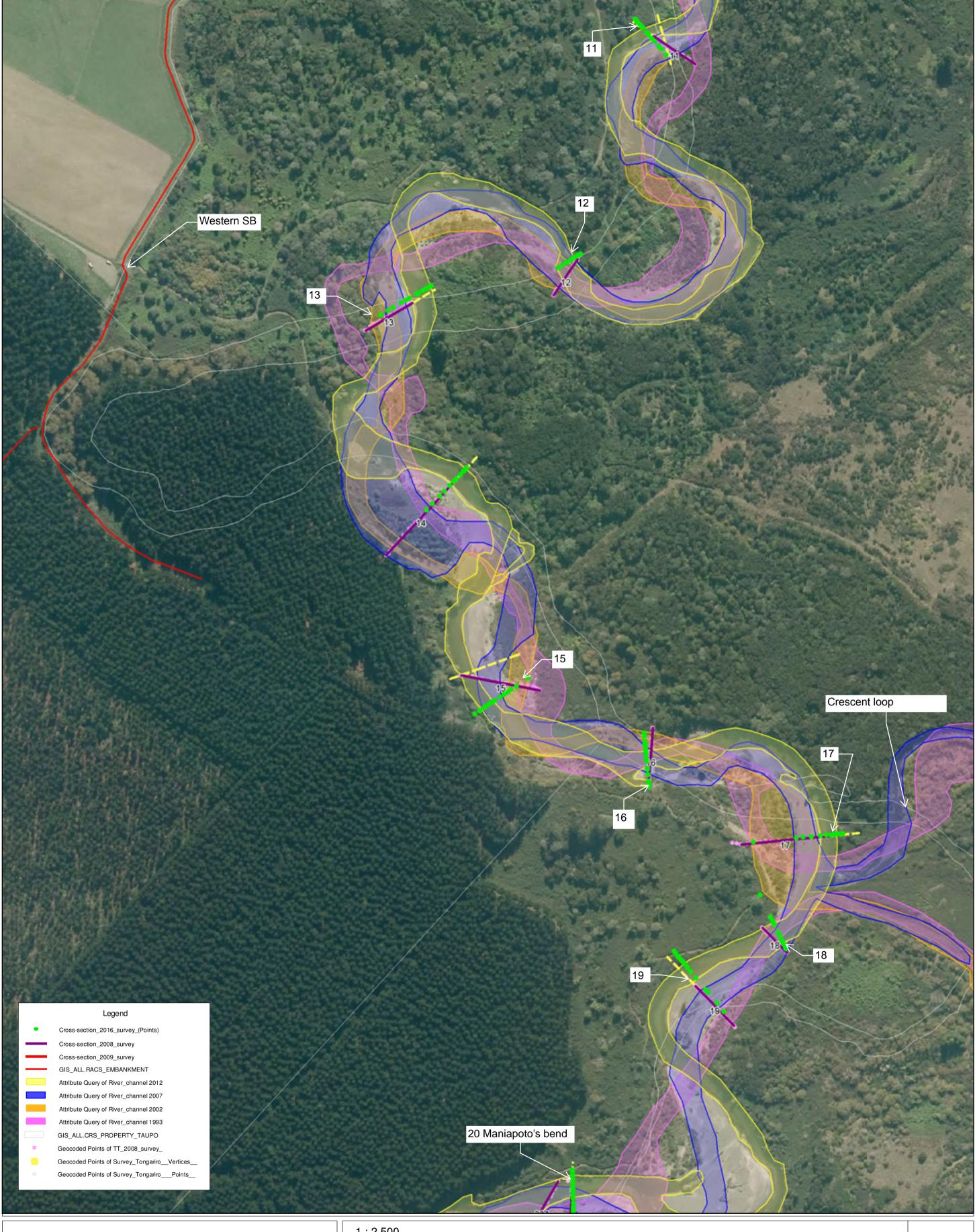
© Waikato Regional Aerial Photography Service (WRAPS) 2007. Imagery captured by Terralink International Limited and sourced from Waikato Regional Council. Licensed under CC BY 3.0 NZ.

© Waikato Regional Aerial Photography Service (WRAPS) 2012. Imagery sourced from Waikato Regional Council. Licensed under CC BY 3.0 NZ.

Cadastral information derived from Land Information New Zealand's Landonline Cadastral Database. CROWN COPYRIGHT RESERVED.



**A2** 

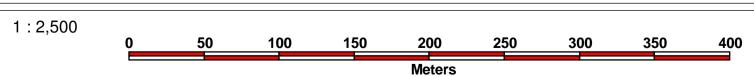


Created by: Russell L
Projection: NZTM
Date: 5 Oct 2015

Status: Draft Request No.: 30920

File name: 30920\_Tauranga\_Taupo\_&\_
Tongariro River Cross-section Survey

For Waikato Regional Council staff only



#### ACKNOWLEDGEMENTS AND DISCLAIMERS

Digital photographic imagery Sourced From Terralink International Limited, 2002. COPYRIGHT RESERVED.

© Waikato Regional Aerial Photography Service (WRAPS) 2007. Imagery captured by Terralink International Limited and sourced from Waikato Regional Council. Licensed under CC BY 3.0 NZ.

© Waikato Regional Aerial Photography Service (WRAPS) 2012. Imagery sourced from Waikato Regional Council. Licensed under CC BY 3.0 NZ.

Cadastral information derived from Land Information New Zealand's

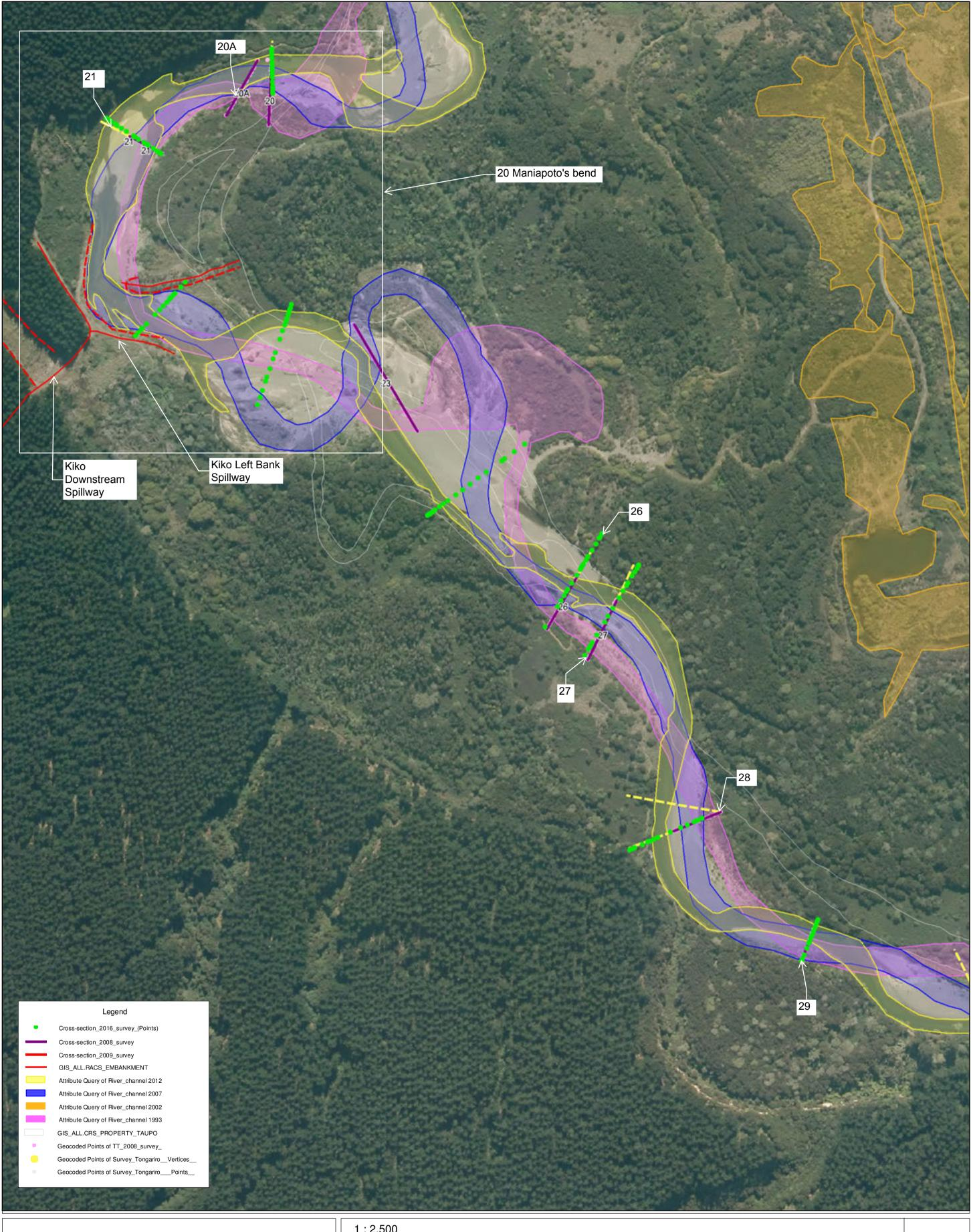
Landonline Cadastral Database. CROWN COPYRIGHT RESERVED.

Properties - GIS Layer
http://obelix.wairc.govt.nz/pls/apex/f?p=135:12:426276865774901::NO::P12\_METADATA\_ID:1068



**A2** 

Acknowledgement

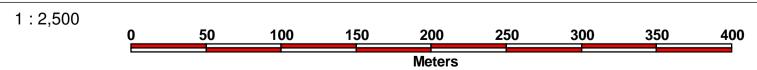


Created by: Russell L Projection: NZTM 5 Oct 2015 Date: File name: 30920\_Tauranga\_Taupo\_&\_

Status: Draft Request No.: 30920

Tongariro River Cross-section Survey

For Waikato Regional Council staff only



#### **ACKNOWLEDGEMENTS AND DISCLAIMERS**

Digital photographic imagery Sourced From Terralink International Limited, 2002. COPYRIGHT RESERVED.

© Waikato Regional Aerial Photography Service (WRAPS) 2007. Imagery captured by Terralink International Limited and sourced from Waikato Regional Council. Licensed under CC BY 3.0 NZ.

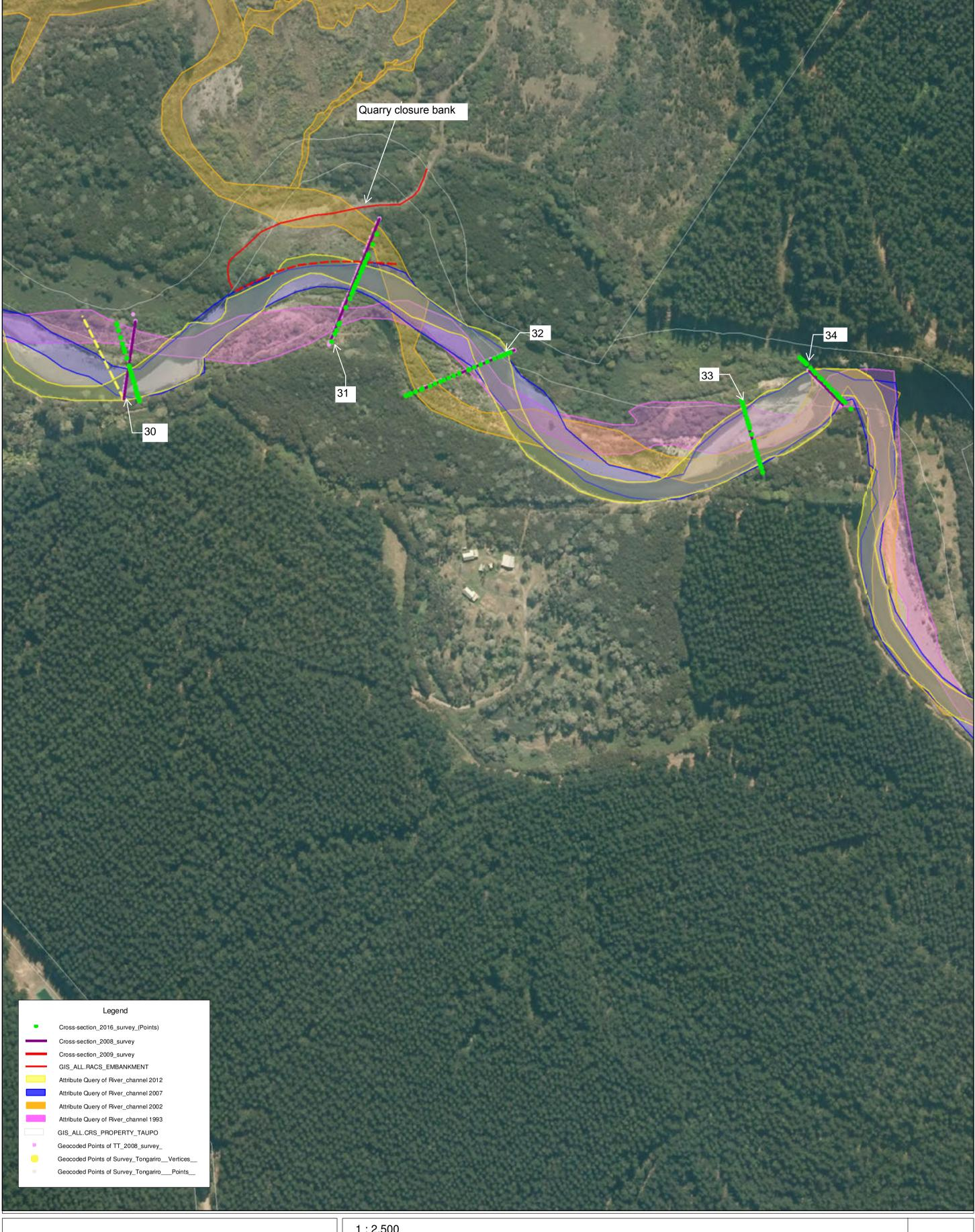
© Waikato Regional Aerial Photography Service (WRAPS) 2012. Imagery sourced from Waikato Regional Council. Licensed under CC BY 3.0 NZ.

Cadastral information derived from Land Information New Zealand's

Landonline Cadastral Database. CROWN COPYRIGHT RESERVED. Properties - GIS Layer http://obelix.wairc.govt.nz/pls/apex/f?p=135:12:426276865774901::NO::P12\_METADATA\_ID:1068 Acknowledgement



**A2** 



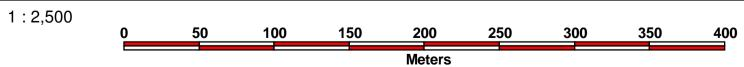
Created by: Russell L
Projection: NZTM
Date: 5 Oct 2015

Status: Draft Request No.: 30920

File name: 30920\_Tauranga\_Taupo\_&\_
Tongariro River Cross-section Survey

Tongamo Tiiver Oross section

For Waikato Regional Council staff only



#### ACKNOWLEDGEMENTS AND DISCLAIMERS

Digital photographic imagery Sourced From Terralink International Limited, 2002. COPYRIGHT RESERVED.

© Waikato Regional Aerial Photography Service (WRAPS) 2007. Imagery captured by Terralink International Limited and sourced from Waikato Regional Council. Licensed under CC BY 3.0 NZ.

© Waikato Regional Aerial Photography Service (WRAPS) 2012. Imagery sourced from Waikato Regional Council. Licensed under CC BY 3.0 NZ.

Cadastral information derived from Land Information New Zealand's Landonline Cadastral Database. CROWN COPYRIGHT RESERVED.

Properties - GIS Layer
http://obelix.wairc.govt.nz/pls/apex/f?p=135:12:426276865774901::NO::P12\_METADATA\_ID:1068
Acknowledgement



**A2**