Collaborative Stakeholders Group

15th SEPT 2014





WAIKATO-TAINUI MARAE

65,000 members68 Marae33 Hapu





OUR TRIBAL STRUCTURE

Te Kauhanganui

- Tribal Parliament
- 68 Marae
- 3 Representatives per Marae

Te Arataura

- Tribal Executive
- 11 Member Executive
- 10 elected from Te Kauhanganui
- 1 appointed as a representative of the King

Tribal Management

- Waikato Raupatu Lands Trust
- Waikato Raupatu River Trust
- Tainui Group Holdings Ltd
- Waikato-Tainui College for Research and Development



OUR MISSION



In the words of Te Puea...

Kia tupu, kia hua, kia puawai To grow, to prosper, to florish.



WHAKATUPURANGA 2050

I am committed to Kiingitanga, fluent in te reo Maaori, strong in my tikanga, healthy, well-educated and financially secure.





ONE TEAM, ONE DIRECTION

Our Purpose...

To grow a prosperous, healthy, vibrant, innovative and culturally strong iwi.













FY14 FINANCIAL PERFORMANCE

1 April 2013 – 31 March 2014

Consolidated Revenue \$74M

Net profit \$70.9M

Tribal asset value \$1.1B

Dividend \$13.9M

Distributions \$6.1M

Regional & National Benefits





A look back in time...

1840's the golden years of Waikato-Tainui..

Before Land Wars and Confiscations..

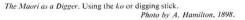


Flourishing Flax, Flour Mills First Farmers and Market Gardeners














Trading goods with Australia, England, America, NZ





Merchant Bankers






Kiingitanga Newspaper – Te Hokioi

First edition printed 1861. 11 years before the first Waikato Times.

Printing press gifted by Vienna State Printing House, Austria.





Protected and supplied the new settlement of Auckland

1849 Governor Grey requested
 Pootatau to provide military
 protection for the new settlement of Auckland against Nga Puhi attack.

"Kia tupato ki te remu o taku kahu" "Beware the fringes of my cloak"

-First Maori King: Pootatau Te Wherowhero



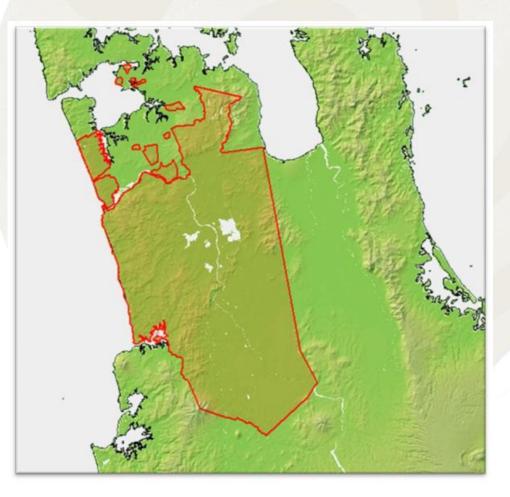


Protecting our lands and natural resources

<u>Kingitanga Movement</u>: Retention of tribal lands and natural resources.

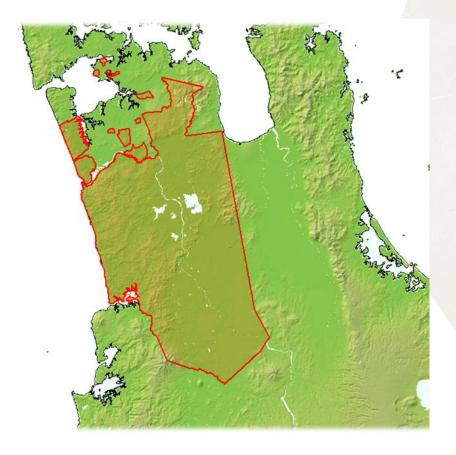
1863 Crown response:

- Fabricated imminent invasion of Auckland by Waikato-Tainui
- NZ Settlements Act
- Invasion of Waikato
- Tribe driven into exile
- 1.2 million acres confiscated






1863 Confiscations



Land and natural resources including the river were confiscated...





1995 Deed of Settlement (Land)

Crown Apology:

Land confiscations were illegal and unjust, caused the loss of life and crippled the welfare of the people of Waikato-Tainui...









2008 Waikato River Settlement New Era of Co-Governance





"Protection and restoration the health and wellbeing of the Waikato River for future generations"



TAI TUMU TAI PARI TAI AO



WAIKATO-TAINUI ENVIRONMENTAL PLAN

TĂINŮ

Launched Koroneihana 2013



Kiingi Taawhiao - Maimai Aroha

Ka maatakitaki iho au ki te riu o Waikato Aanoo nei hei kapo kau ake maaku ki te kapu o taku ringa, Ka whakamiri noa i toona aratau E tia nei he tupu pua hou.

Kia hiwa ake au i te tihi o Pirongia, Inaa, hei toronga whakaruruhau moona ki tooku tauawhirotanga.

Anaa! Te ngoto o toona ngawhaa i ngoona uma kiihai i aarikarika a Maungatautari, a Maungakawa, ooku puke maunga, ngaa taonga tuku iho.
Hoki ake nei au ki tooku awa koiora me ngoona pikonga He kura tangihia o te maataamuri.

E whakawhiti atu ai i te koopuu maania o Kirikiriroa, Me ngoona maara kai, te ngawhaa whakatupu ake o te whenua moomona, Hei kawe ki Ngaaruawaahia, te huinga o te tangata.

Araa, te pae haumako, hei okiokinga moo taku Upoko, Hei tirohanga atu maa raro i ngaa huuhaa o Taupiri.

Kei reira raa, kei te oroko hanganga o te tangata, Waahia te tuungaroa o te whare, te whakaputanga moo te Kiingi





Kiingi Taawhiao - Maimai Aroha

I look down on the valley of Waikato, as though to hold it in the hollow of my hand and caress its beauty, like some tender verdant thing.

I reach out from the top of Pirongia, as though to cover and protect its substance with my own See how it bursts through the full bosoms of Maungatautari and Maungakawa, hills of my inheritance.



The river of life, each curve more beautiful than the last. Across the smooth belly of Kirikiriroa, its gardens bursting with the fullness of good things, towards the meeting place at Ngaaruawaahia.

There on the fertile mound I would rest my head, and look through the thighs of Taupiri.

There at the place of all creation...let the King come forth



Waikato-Tainui Environmental Plan

- Waikato-Tainui aspires to the restoration of the environment to the state that Kiingi Taawhiao observed when he composed his maimai aroha.
- Maimai aroha is the key driver and environmental indicator.
- Our Matauranga Maori



Key Priority – Towards Environmental Enhancement

 Waikato-Tainui is in favour of an approach to resource use and activity operation that sees a net benefit back to the environment in such a way that the environment is actually enhanced from the resource use, activity, or development.



Key Objective - Water Quality

 Water quality is such that fresh water within the rohe of Waikato-Tainui are fishable, swimmable and drinkable in all places (with water quality to the level that Kingi Tawhiao could have expected in his time 1860's).













 Waikato-Tainui supports the healthy rivers plan change to restore and protect the Waikato and Waipa Rivers.



Healthy River for a healthy future...











