Integrated Catchment Management Directorate

Presentation to Healthy Rivers Wai Ora CSG 19 February 2016



Healthy environment Strong economy



1953 Flood: Waikato River at Rangiriri

Lake Waikare

Waikato River Main channel

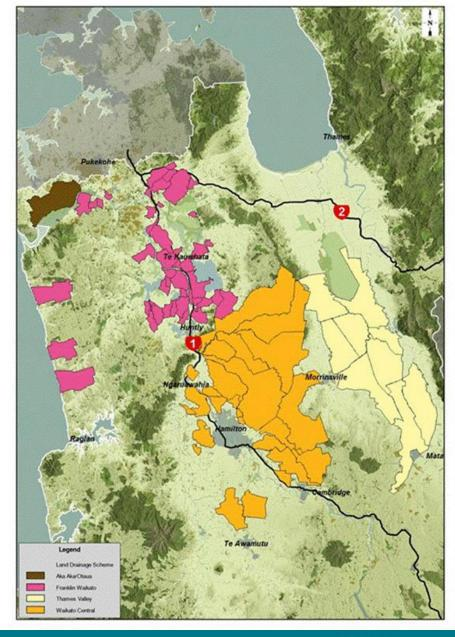
Healthy environment

Strong economy



Land Drainage

- Drainage areas were developed at turn of century
- Formed under Land Drainage Act 1908 to create an efficient network and equitable income base
- Each drainage area is selffunding via targeted rates (80 administered by WRC in Waikato; additional TLA and private districts)





Healthy environment

Strong economy

Basis of WRC land drainage

- Land drainage is a part of WRC core business
- Primary function to manage groundwater levels
- Secondary function to clear ponded water within three days for a 10 year run off event
- Only a specific arterial network (main drainage channel) is maintained
- Ongoing requirement for access to undertake maintenance – key planning consideration for council



Healthy environment Strong economy

Drainage maintenance and setbacks

- Maintenance provided by spraying or machine cleaning
- Fencing and planting can impact ability to undertake drain maintenance
- Distance of setback is critical to enable maintenance to be undertaken






Healthy environment

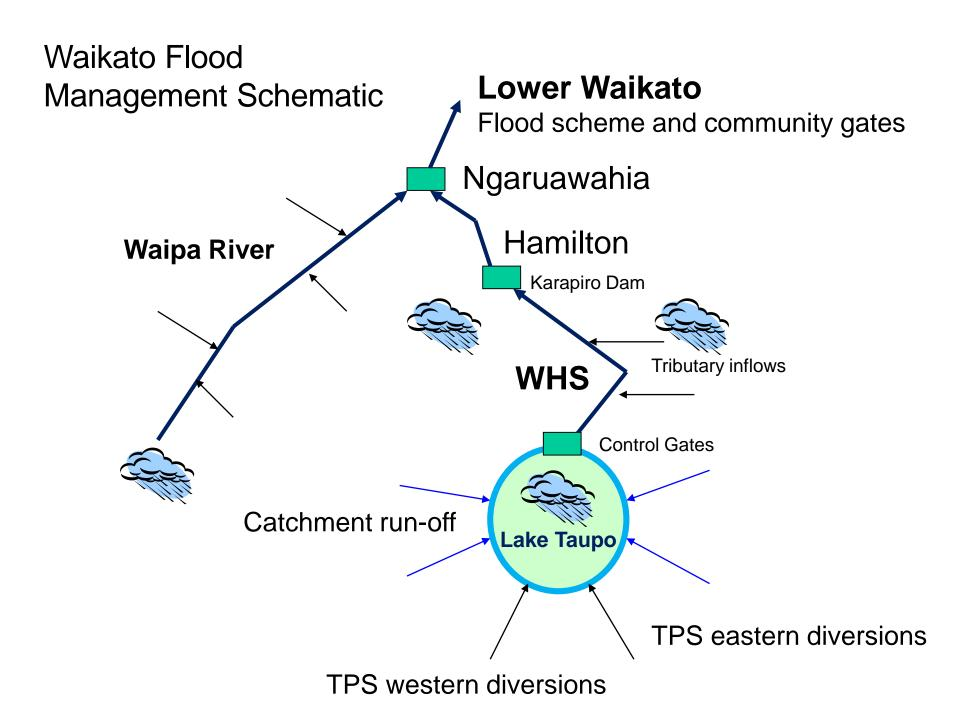
Strong economy

Waikato River Flood Management

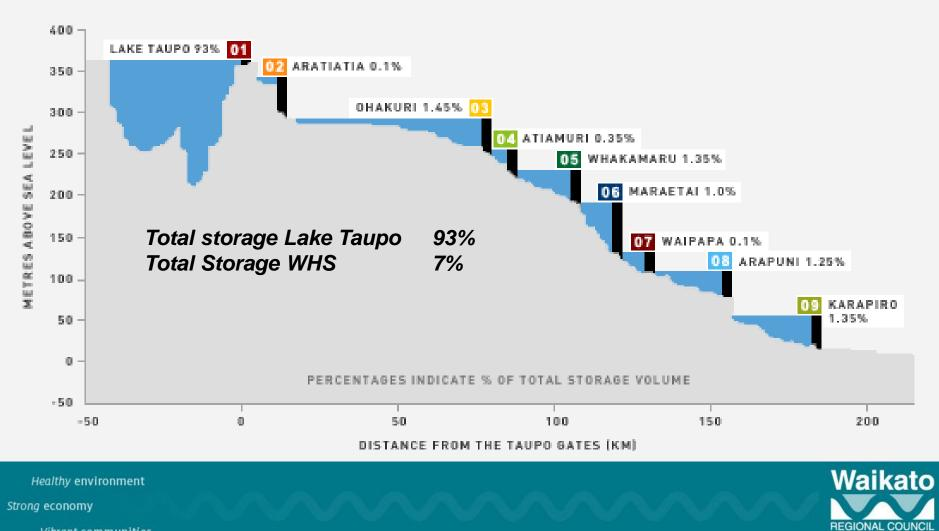


Waikato

Healthy environment
Strong economy



Waikato Hydro System (relative storage)



Te Kaunihera a Rohe o Walkati

Waipa/Waikato River confluence, July 1998





6 WAIPA CATCHMENT PLAN Te Rautakinga mō Waipa Awa

Developed with co-funding from







Lower Waikato Context



- Scheme directly protects
 ~17,200 ha land
- Zone asset replacement value
 ~\$146,367,000 (31/12/14)
- Estimated value of economic activity protected by scheme ~326 million p.a. (2009)
- Protects nationally significant infrastructure, e.g. SH1, rail, national grid and natural gas lines



Healthy environment Strong economy Vibrant communities.

Lower Waikato Context



Annual rates levied – Flood protection 2016

- Waikato-Waipa incl.
- Lower Waikato

\$10.832m \$6.207m

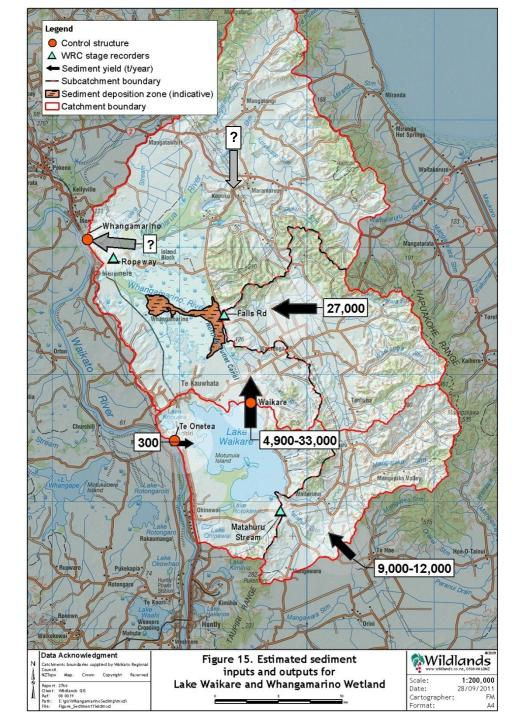
	L.Waikato	Waikato-Waipa
Stopbanks	250 km	
Pump Stations	64	
Control gates	3	

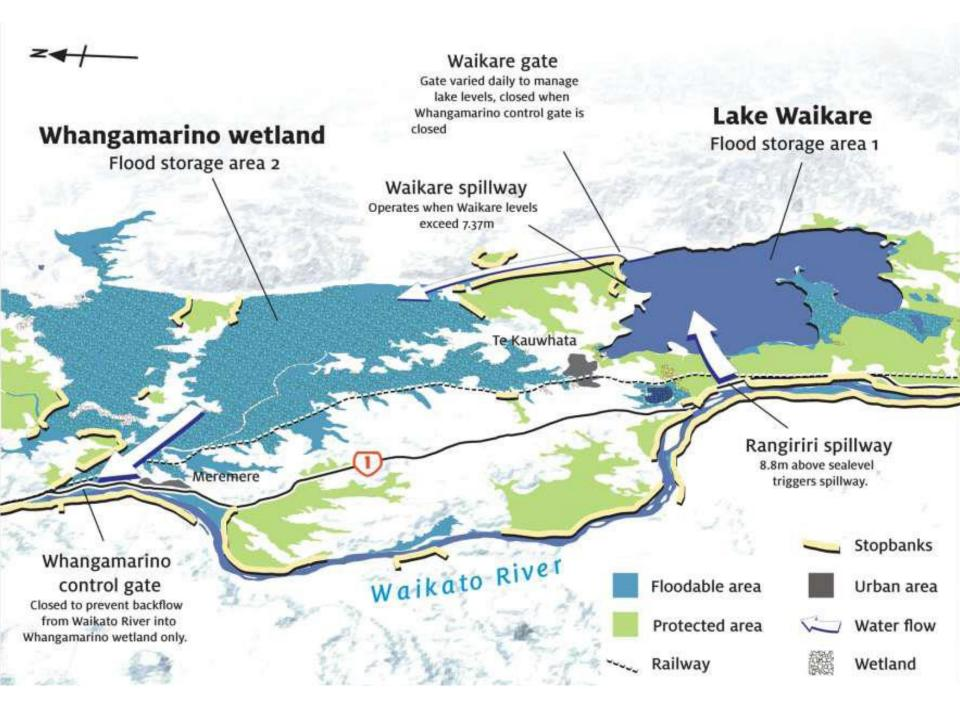


Healthy environment
Strong economy

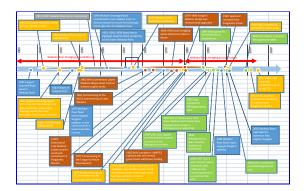
Rangiriri Spillway – 1998







Historical Background



- Illustrates key dates and events over last 100 years
- Provides context and appreciation of the range of influencing factors, complexities and agencies over time
 - 1982 Central Government withdraws on completion of the capital works
- Further development and changes within the catchment are expected – environmental performance is lifting and..
- Increased expectations from co management partners, ratepayers, stakeholders and communities



Healthy environment Strong economy Vibrant communities.

Lake Waikare/Whangamarino CMP

Whangamarino wetland

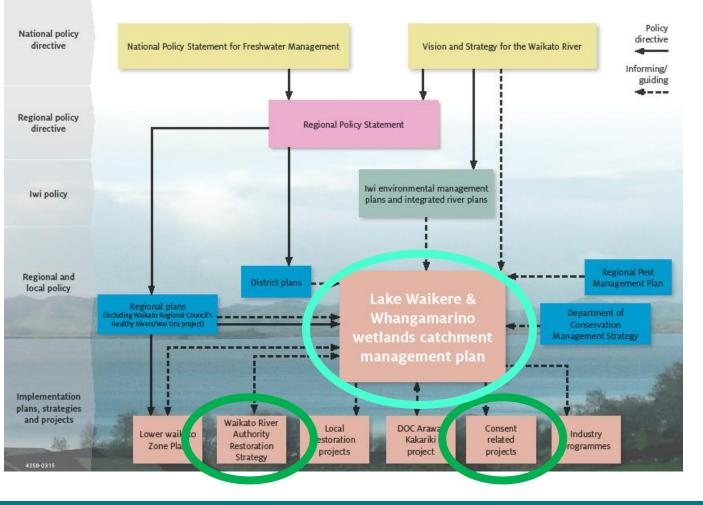
Ramsar status

 Strong biodiversity aspect

- Degradation over 100+ years
- Changed land use /extent (encroachment) hydrology, water quality, invasive species (inc. Koi carp)
- Conferred 1989. Limited data: spatial, historic, trends
- Sediment deposition (more akin to estuarine modelling / monitoring; mixing in some areas; largely local other areas).
- Partial, limited modelling to date.
- Different spatial activities and magnitudes likely required.
- Co-ordinated interventions across hydrology, land use, water quality, invasive species likely required.



Lake Waikare / Whangamarino CMP



CMP

- additional tech work
- pull all info together
- inform targets
- inform interventions

Restoration strategy

 prioritisation of interventions in LW & L.Waikare

S128

 works in/around gate/canal



Healthy environment

Strong economy

Considerations relevant to plan change process

- Catchment planning role in informing/refining interventions, targets and monitoring
- Existing flood infrastructure benefits to region
- Drainage service and farming access to drains and drain contribution to water quality
- Property plans variety of levels of detail/expectation
- Stock access drains to be included
- Land owner knowledge, engagement lessons to date
- Capacity/capability lessons to date

Waikato

Healthy environment Strong economy Vibrant communities.

Presentation

concludes



Healthy environment
Strong economy

