Protecting the significant values of Whangamarino wetland





University of Waikato

Wetlands and outstanding freshwater bodies in the NPS-FM

Objective A2 (water quality):

- The overall quality of fresh water within a region is maintained or improved while:
 - a) protecting the significant values of outstanding freshwater bodies;
 - b) protecting the significant values of wetlands; and
 - c) improving the quality of fresh water in water bodies that have been degraded by human activities to the point of being overallocated.

Objective B4 (water quantity):

 To protect significant values of wetlands and of outstanding freshwater bodies.

Significant values of wetlands

"... a wetland may have a significant value related to native biodiversity, fisheries, geomorphology, culture, science, recreation, landscape, water yield regulation, denitrification, or water purification).

Any conflicts between protection measures for different values will need to be resolved."

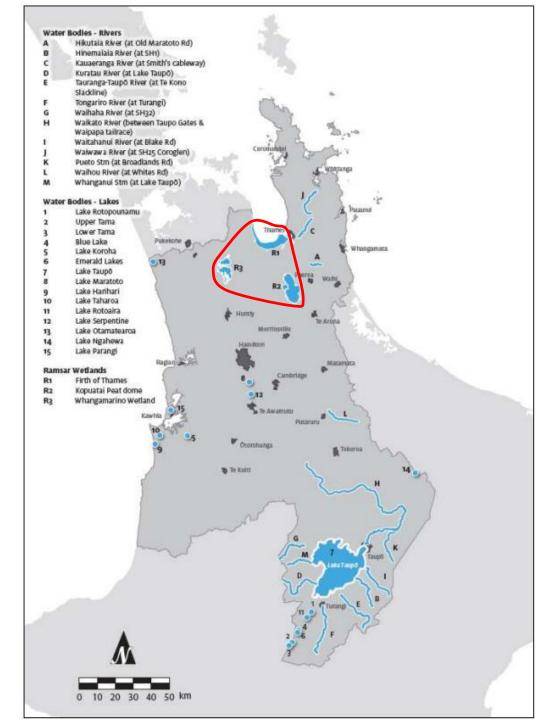
MfE 2015: A Guide to the NPS-FM 2014



Waikato RPS

Freshwater bodies and wetlands to be included in the identification of OFWBs and significant values of wetlands (Method 8.2.1)

Ramsar wetlands



Significant values of Whangamarino Wetland

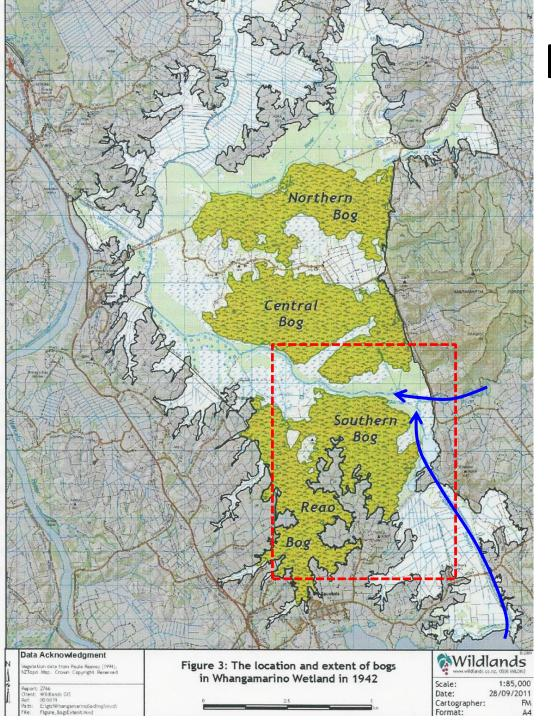
- Includes the spectrum of wetland types
 - marsh, swamp, fen, bog
- Degradation of high value ecosystem types



Whangamarino bog vegetation



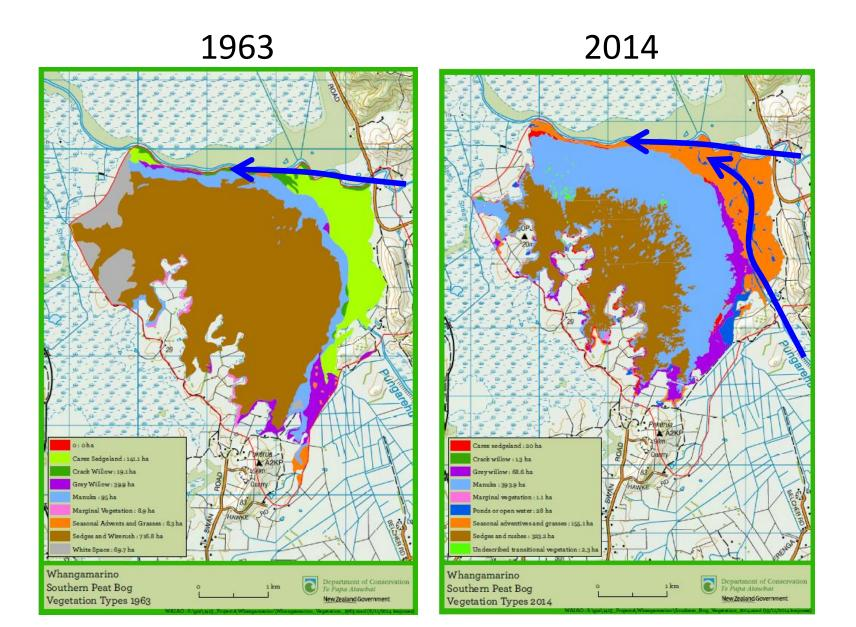
Corybas carsei



Reduction in highvalue ecosystems

- 1942 bog extent

Reduction in high-value ecosystem extent



Why a wetland FMU?

- Apply "lake FMU" logic
- "Significant values of wetlands" importance in NPS-FM
- International Ramsar status
- Likely OFWB status
- Unlikely to gain the necessary attention if just a component of wider Lower Waikato FMU

How might the wetland FMU be managed differently?

- Contaminant focus sediment/P
 - Wetland stock exclusion
 - Wider stock exclusion rules in catchment streams
 - Cultivation management rules
- Flood management
 - Suspended sediment reduction targets Lake Waikare
 - Wetland water level limits on Waikare discharge



