

ANALYSIS REPORT					Page 1 of 3
Client:	P Chandler		Lab No:	1735884	DWAPv1
Contact:	P Chandler		Date Received:	07-Mar-2017	
	PO Box 4		Date Reported:	13-Mar-2017	
	Waitomo Caves 3943		Quote No:		
			Order No:		
			Client Reference		
			Submitted By:	P Chandler	
Sample Ty	/pe: Aqueous				
Sample Name:		e Name:	Mangawhitikau 07-Mar-2017 10:00 am	Guideline	Maximum Acceptable
Lab Number:		lumber:	1735884.1	Value	Values (MAV)
Routine Wat	er + E.coll profile Kit			1	
Escherichia coli MPN / 100mL		N / 100mL	> 200	-	<1
Routine Wat	er Profile			1	
pH pH Units		pH Units	8.0	7.0-8.5	-
Total Alkalinity g/m ³ as CaO		as CaCO ₃	76	-	-
Free Carbon Dioxide g/m ^o at 25°C		1º at 25°C	1.7	-	-
Total Hardness g/m ^a as CaCO ₃		as CaCO ₃	82	< 200	-
Electrical Conductivity (EC) mS/m			19.0	-	-
Electrical Conductivity (EC) µS/cm			190	-	-
Approx Total Dissolved Salts g/m ³			128	< 1000	-
		g/m ^a	0.0102	-	1.4
		g/m>	30	-	-
		g/m ^a	< 0.00053	<1	2
		g/m ^a	0.152	< 0.2	-
		g/m ^a	1.42	-	-
		g/m²	0.0055	< 0.04 (Staining) < 0.10 (Taste)	0.4
Total Potassium g/m ³			0.96	-	-
-		g/m ^a	6.1	< 200	-
		g/m²	< 0.0011	< 1.5	-
Chioride g/m ³			7.3	< 250	-
Nitrate-N g/m³			0.93	-	11.3
Sulphate g/m³		g/m ²	3.8	< 250	-

Note: The Guideline Values and Maximum Acceptable Values (MAV) are taken from the publication Drinking water Standards for New Zealand 2005 (Revised 2008), Ministry of Health. Copies of this publication are available from http://www.headth.gout.nz/publication/drinking-water-standards-new-zealand-2005-revised-2008

The Maximum Acceptable Values (MAVs) have been defined by the Ministry of Health for parameters of health significance and should not be exceeded. The Guideline Values are the limits for aesthetic determinands that, if exceeded, may render the water unattractive to consumers.

Note that the units g/m^a are the same as mg/L and ppm

onal Plan Change 1

to submission by Peter and Libby Chandler

277 Te Anga Road

Waitomo Caves



This Laboratory is accredited by International Accreditation New Zealand (MAZ), which represents New Zealand in the International Laboratory Accreditation Cooperation (LAG). Through the LAC Mutual Recognition Arrangement (LAC-MRA) this accreditation is Internationally recognized. The tests reported herein have been performed in accordance with the terms of accreditation, with the exception of tests market - which are not accredited.

Recreational Caver Hamilton Tomo Group, New Zealand Speleological Society.

- Cave Tour Operators, Original Black Water Rafting. 17 years Spellbound Glowworm Cave 16 years.
- NZ Vice President , Australasian Cave and Karst Management Association.
- Landowners SH 37, Waipuna Road
- Te Araroa Trail Volunteer and enthusiast


Landowners







Finite limits on nutrients would be better to protect such amenity resources. Macroinvertebrates- bugs under rocks are a great indicator of water quality.



Sternoperla

- Only in very pure water
- Adults had been seen occasionally 2000-2015
- Recently only seen in
- Waipuna Cave 2019 (forested catcment)

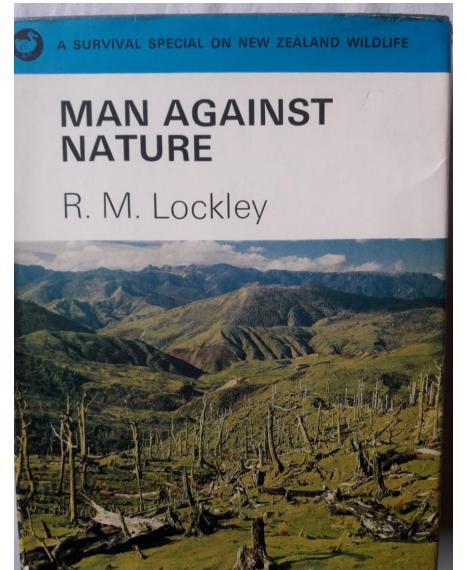


Annual Water Testing- low flow- March

- Since 2017 only
- Nitrate levels 0.97 ,0.93 g/M3

We support initiatives to make rivers swimmable!

- Plenty of examples both good and bad
- General intensification of hill county farming around here over last 30 years
- Farm runoff contributes to turbidity
- Also high bacterial counts in streams
- used for swimming. Black Water Rafting
- and Adventure Cave Tours
- Need to mitigate these effects!




Summer - mountainbike ride/ walk/swim Moakurarua stream.Only stream on Te Araroa Trail between Pirongia and Waitomo Caves (60km)



Soil Erosion, easily fixed but nothing done.





Wetlands- removal in headwaters= increased flood events. February 2004 huge flood event.

Grazing on steep hills- loss of topsoil. Welcome initiatives to retire and plant these steep hillsides

Cavers notice when entrances are blocked by sediment.

- Shangri La Cave , Fullerton Road (middle entrance was blocked)
- Haggas Hole Te Anga Road
- Henry VIII, Gardeners Gut (now re opened after much effort)

In Summary

- Since April 2017 when this submission was made there has been continued talk about water quality, forestry and mitigation of climate change.
- A higher carbon price, and agricultural emissions being included in the ETS could change hill country farming alot.
- It is noted that international air travel is not.

Chart from Raglan Seminar about climate change on coastal communities.

